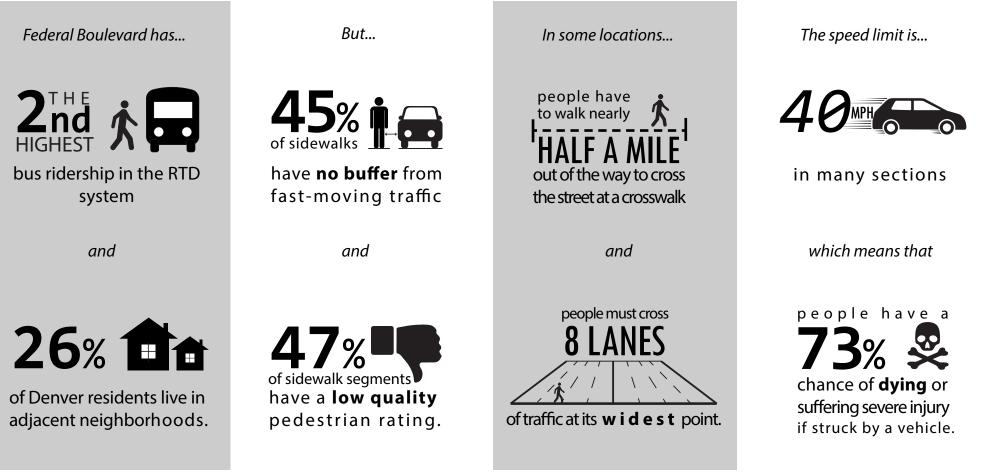
NORTH FEDERAL BOULEVARD





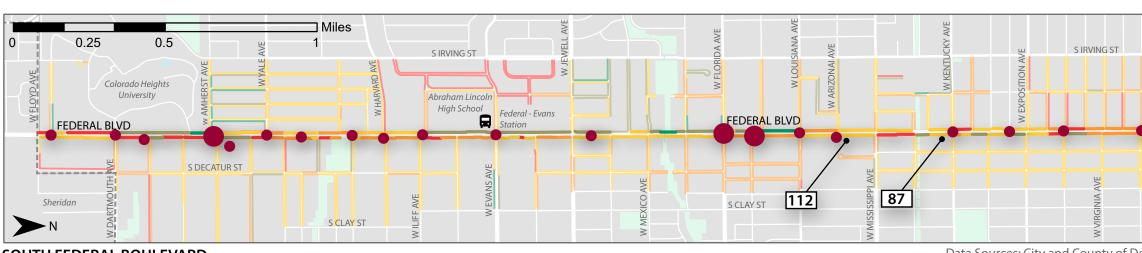
of al pedestrian-involved crashes in Denver were on **Federal Boulevard**

and Federal Boulevard's 2017 fatality rate is


MORE THAN TIMES the average for urban streets in Colorado.

154

S CLAY ST



SOUTH FEDERAL BOULEVARD



Data Sources: City and County of Denver; Federal Boulevard Corridor Plan (2017); WalkDenver; WALKscope

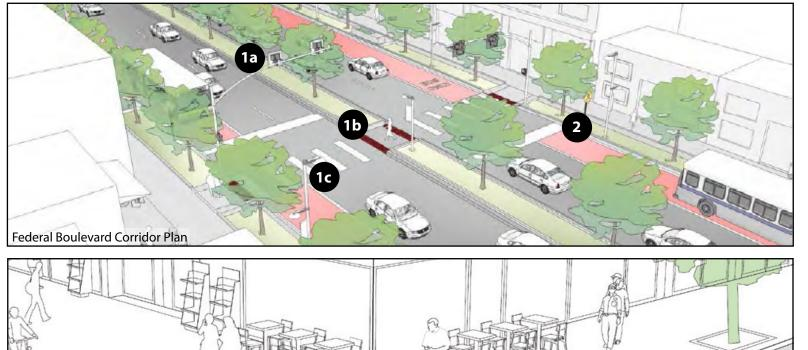
S DECATUR ST

FEDERAL BLVD

163

STEPS TO A SAFER 5 FEDERAL BOULEVARD

Since 2012, 21 people have lost their lives while walking on Federal Boulevard in Denver.



NACTO, Global Designing Cities Initiative

1. Add traffic calming measures

a. Raised, planted medians limit dangerous turning motions and slow traffic.

b. Pedestrian median refuges shorten crossing distances and provide a safe place to wait.

c. High-visibility, mid-block crossings provide safe connections to destinations.

d. Reduced turning radii slow turning vehicles and increase pedestrian space.

2. Dedicate transit lanes

Dedicated transit lanes will reduce conflict between travel modes, improve transit service, and help calm traffic.



3. Revise state law

Automated speed enforcement—currently illegal on Federal Boulevard—is a proven technique used worldwide to reduce speed-related injuries and fatalites. When deployed effectively, it actually results in fewer citations as safer travel speeds become the norm.



IT'S TIME TO FIX **FEDERAL BOULEVARD**